


ojects\234						THIS DRAWING AND DESIGN IS THE PROPERTY OF MCELHANNEY AND SHALL NOT BE USED, REUSED OR REPRODUCED WITHOUT THE CONSENT OF MCELHANNEY. MCELHANNEY WILL NOT BE HELD RESPONSIBLE FOR	
341\Projec						THE IMPROPER OR UNAUTHORIZED USE OF THIS DRAWING AND DESIGN.	
E: X:\23						THIS DRAWING AND DESIGN HAS BEEN PREPARED FOR THE CLIENT IDENTIFIED, TO MEET THE STANDARDS AND REQUIREMENTS OF THE APPLICABLE PUBLIC AGENCIES AT THE TIME OF PREPARATION. MCELHANNEY, ITS	
:03 FILE: I						EMPLOYEES, SUBCONSULTANTS AND AGENTS WILL NOT BE LIABLE FOR ANY LOSSES OR OTHER CONSEQUENCES RESULTING FROM THE USE OR RELIANCE UPON, OR ANY CHANGES MADE TO, THIS DRAWING, BY ANY THIRD PARTY, INCLUDING CONTRACTORS, SUPPLIERS, CONSULTANTS AND STAKEHOLDERS, OR THEIR	
20, 10: 						EMPLOYEES OR AGENTS, WITHOUT MCELHANNEY'S PRIOR WRITTEN CONSENT.	
8 F	В 2024-09-20	ISSUED FOR REVIEW	LJ	KU	KU	INFORMATION ON EXISTING UNDERGROUND FACILITIES MAY NOT BE COMPLETE OR ACCURATE. Mcelhanney, ITS EMPLOYEES AND DIRECTORS ARE NOT RESPONSIBLE NOR LIABLE FOR THE LOCATION OF ANY	
: 2024	A 2024-08-30	ISSUED FOR REVIEW	LJ	KU		UNDERGROUND CONDUITS, PIPES, CABLES OR OTHER FACILITIES WHETHER SHOWN OR OMITTED FROM THIS	
DATE:	ev Date	Description	Drawn	Design	App'd	PLAN. PRIOR TO CONSTRUCTION CONTRACTOR SHALL EXPOSE LOCATIONS OF ALL EXISTING FACILITIES BY HAND DIGGING OR HYDROVAC AND ADVISE THE ENGINEER OF POTENTIAL CONFLICTS.	ORIGINAL DWG SIZE: ANSI



UTILITY LOCATES

NO RESPONSIBILITY IS IMPLIED OR ASSUMED BY THE ENGINEER/LANDSCAPE ARCHITECT AS TO THE LOCATION AND ELEVATION OF ANY UTILITY. THE CONTRACTOR IS RESPONSIBLE FOR DETERMINING THE EXISTENCE AND LOCATION OF ALL UTILITIES THAT MAY BE IMPACTED AND MUST CONTACT THE VARIOUS UTILITY COMPANIES FOR THIS SITE PRIOR TO COMMENCEMENT OF ANY OPERATIONS. PROVIDE ENGINEER/LANDSCAPE ARCHITECT WITH COPY OF ALL LOCATE REPORTS.



KEY PLAN

SCALE N.T.S.

PLANTING NOTES

PROPOSED

170 UNITS (MAX 250 UNITS)

37% (31280 sq.m.)

4.5m TO 7.6m

4.5m

10.0m +

6.0m

10.0m +

- 1. ALL LANDSCAPING WORK AND MATERIALS SHALL CONFORM TO THE LATEST EDITION OF THE CANADIAN LANDSCAPE STANDARD AND BE IN ACCORDANCE WITH CITY OF PRINCE GEORGE STANDARDS/GUIDELINES.
- 2. ALL PLANT MATERIAL TO COME FROM A CERTIFIED DISEASE-FREE NURSERY. PROVIDE CERTIFICATION UPON REQUEST.
- 3. ALL PLANTING BED AND TREE WELLS TO HAVE A MINIMUM OF 75mm DEEP BARK MULCH. ENSURE CLEAR RADIUS OF 100mm AROUND PLANT STEM.
- 4. SOD TO BE NO.1 GRADE GROWN FROM CERTIFIED SEED OF IMPROVED CULTIVARS REGISTERED FOR SALE IN B.C. AND SHALL BE DROUGHT TOLERANT.
- 5. STAKE TREE LOCATIONS AND BED EDGES FOR APPROVAL BY LANDSCAPE ARCHITECT.
- 6. PROVIDE GROWING MEDIUM DEPTHS/VOLUMES AS FOLLOWS: TREES - 1000mm DEPTH
- PLANTING BEDS (SHRUBS | PERENNIALS) 450mm CONTINUOUS DEPTH LAWN - 150mm CONTINUOUS DEPTH

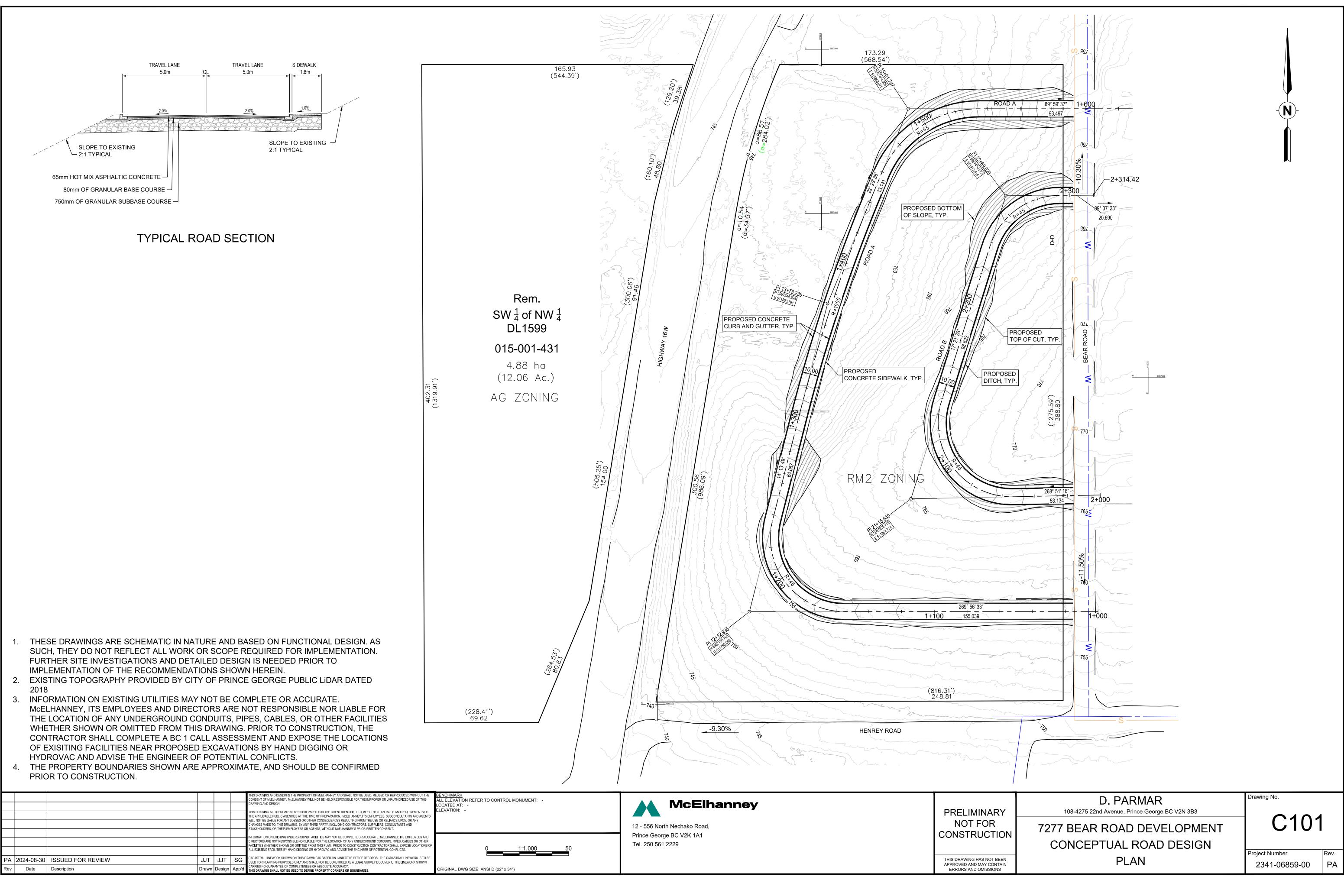
- CONFORM TO THE SITE GRADING AND DRAINAGE CIVIL DRAWINGS. ENSURE POSITIVE DRAINAGE ON
- 4. ALL LANDSCAPE AREAS SHALL BE AUTOMATICALLY
- 5. VERIFY ALL DIMENSIONS, ELEVATIONS, AND DATUM. REPORT ANY ERRORS AND/OR DISCREPANCIES TO

LEGAL DESCRIPTION: THE SOUTH WEST 1/4 OF THE NORTH WEST 1/4 OF DISTRICT LOT 1599 CARIBOO DISTRICT EXCEPT PLANS H705, 22760, PGP35931 AND EPP64091

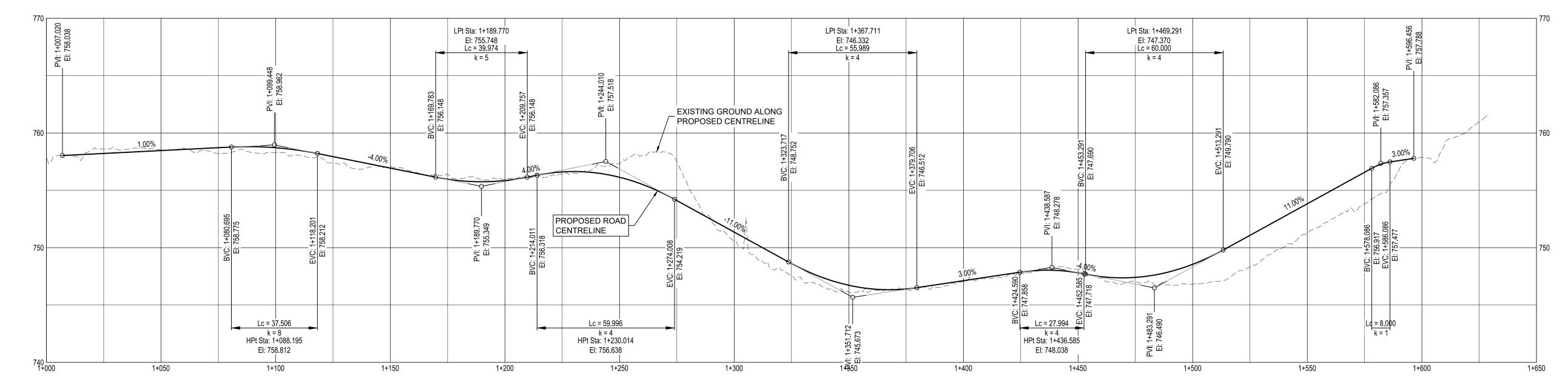
PERMITTED 30 UNITS/HA (252.3 UNITS) 55% (46207 sq.m.)

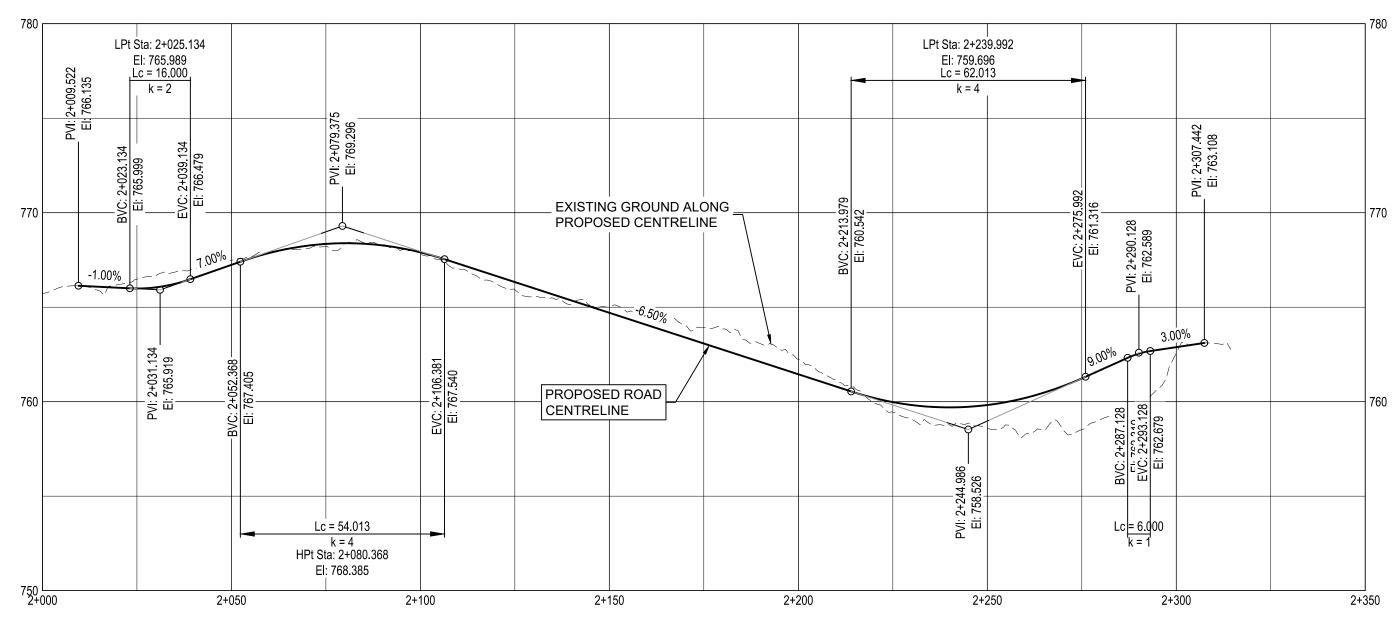
D. PARMAR

Drawing No. 108-4275 22nd Avenue, Prince George BC V2N 3B3 L101 7277 BEAR ROAD DEVELOPMENT CONCEPT LAYOUT PLAN Project Number Rev. 2341-06859-00 PΒ



McElhanney ANSI D - 2024-(



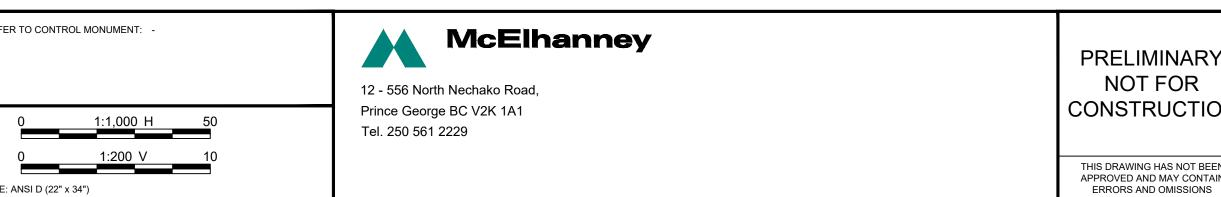


CHANGES MADE TO, THIS DRAWING, BY ANY THIRD PARTY, INCLUDING CONTRACTORS, SUPPLIERS, CONSULTANTS AND STAKEHOLDERS, OR THEIR EMPLOYEES OR AGENTS, WITHOUT MGELHANNEY'S PRIOR WRITTEN CONSENT. INFORMATION ON EXISTING UNDERGROUND FACILITIES MAY NOT BE COMPLETE OR ACCURATE. MGELHANNEY, ITS EMPLOYEES AND DIRECTORS ARE NOT RESPONSIBLE NOR LIABLE FOR THE LOCATION OF ANY UNDERGROUND CONDUITS, PIPES, CABLES OR OTHER FACILITIES WHETHER SHOWN OR OMITTED FROM THIS PLAN. PRIOR TO CONSTRUCTION CONTRACTOR SHALL EXPOSE LOCATIONS OF ALL EXISTING FACILITIES BY HAND DIGGING OR HYDROVAC AND ADVISE THE ENGINEER OF POTENTIAL CONFLICTS. CADASTRAL LINEWORK SHOWN ON THIS DRAWING IS BASED ON LAND TITLE OFFICE RECORDS. THE CADASTRAL LINEWORK IS TO BE USED FOR PLANNING PURPOSES ONLY AND SHALL NOT BE CONSTRUED AS A LEGAL SURVEY DOCUMENT. THE LINEWORK SHOWN CARRIES NO GUARANTEE OF COMPLETENESS OR ABSOLUTE ACCURACY.	
CHANGES MADE TO, THIS DRAWING, BY ANY THIRD PARTY, INCLUDING CONTRACTORS, SUPPLIERS, CONSULTANTS AND STAKEHOLDERS, OR THEIR EMPLOYEES OR AGENTS, WITHOUT MœLHANNEY'S PRIOR WRITTEN CONSENT. INFORMATION ON EXISTING UNDERGROUND FACILITIES MAY NOT BE COMPLETE OR ACCURATE. MœLHANNEY, ITS EMPLOYEES AND DIRECTORS ARE NOT RESPONSIBLE NOR LIABLE FOR THE LOCATION OF ANY UNDERGROUND CONDUITS, PIPES, CABLES OR OTHER FACILITIES WHETHER SHOWN OR OMITTED FROM THIS PLAN. PRIOR TO CONSTRUCTION CONTRACTOR SHALL EXPOSE LOCATIONS OF	0 1.
CHANGES MADE TO, THIS DRAWING, BY ANY THIRD PARTY, INCLUDING CONTRACTORS, SUPPLIERS, CONSULTANTS AND STAKEHOLDERS, OR THEIR EMPLOYEES OR AGENTS, WITHOUT McELHANNEY'S PRIOR WRITTEN CONSENT. - INFORMATION ON EXISTING UNDERGROUND FACILITIES MAY NOT BE COMPLETE OR ACCURATE. McELHANNEY, ITS EMPLOYEES AND DIRECTORS ARE NOT RESPONSIBLE NOR LIABLE FOR THE LOCATION OF ANY UNDERGROUND CONDUITS, PIPES, CABLES OR OTHER	0 1.
CHANGES MADE TO, THIS DRAWING, BY ANY THIRD PARTY, INCLUDING CONTRACTORS, SUPPLIERS, CONSULTANTS AND — STAKEHOLDERS, OR THEIR EMPLOYEES OR AGENTS, WITHOUT McELHANNEY'S PRIOR WRITTEN CONSENT.	
CHANGES MADE TO, THIS DRAWING, BY ANY THIRD PARTY, INCLUDING CONTRACTORS, SUPPLIERS, CONSULTANTS AND	
WILL NOT BE LIABLE FOR ANY LOSSES OR OTHER CONSEQUENCES RESULTING FROM THE USE OR RELIANCE UPON, OR ANY	
THIS DRAWING AND DESIGN HAS BEEN PREPARED FOR THE CLIENT IDENTIFIED, TO MEET THE STANDARDS AND REQUIREMENTS OF THE APPLICABLE PUBLIC AGENCIES AT THE TIME OF PREPARATION. MCELHANNEY, ITS EMPLOYEES, SUBCONSULTANTS AND AGENTS	ELEVATION: -
CONSENT OF MEELHANNEY. MEELHANNEY WILL NOT BE HELD RESPONSIBLE FOR THE IMPROPER OR UNAUTHORIZED USE OF THIS DRAWING AND DESIGN.	ALL ELEVATION REFER TO CONTROL MONI LOCATED AT: -
	BENCHMARK

:: 2024-08-30, 11:37 FILE: \\corp\TAL-COLO\2341\Projects\2341-06859-00 Parmar - Hwy 16W Rezoning and Subdivision\10.0 Drawings\10.1 Engineering\10.1.3 Models\Hwy 16W\C-MODL2

ROAD A - PROFILE

ROAD B - PROFILE



	D. PARMAR	Drawing No.	
RY	108-4275 22nd Avenue, Prince George BC V2N 3B3	C201	
ION	7277 BEAR ROAD DEVELOPMENT		
	CONCEPTUAL ROAD DESIGN		
BEEN	PROFILE	Project Number	Rev.
NTAIN NS		2341-06859-00	PA

DESTROY ALL PRINTS BEARING PREVIOUS REVISION