## **ST. LAWRENCE AVENUE** REZONING & OCP AMENDMENT APPLICATION CP100205/RZ100808

STLAW

100.77

RS1m

RSI

P2 Alth

Refs Tar

40

RTS

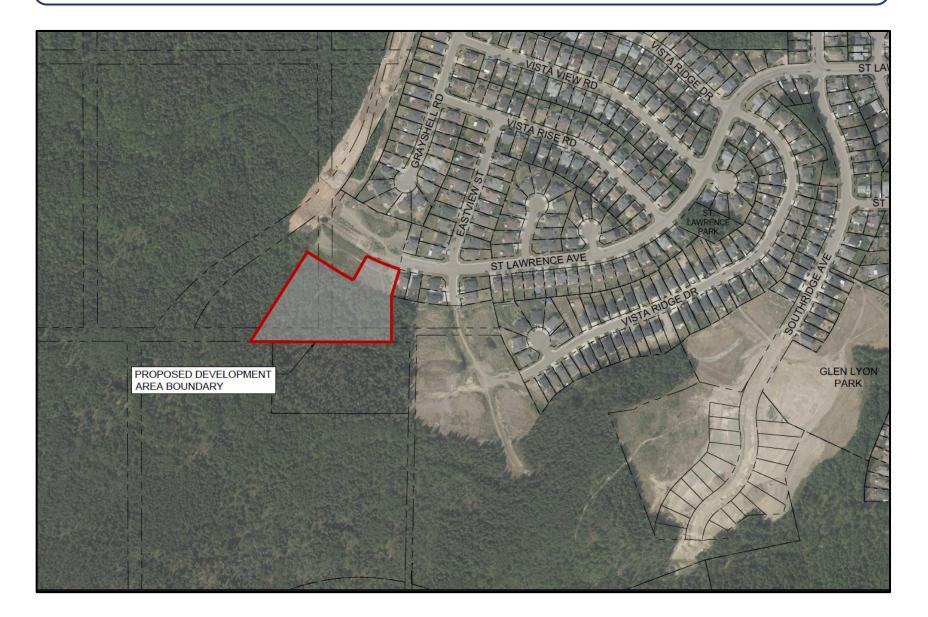
P2

MARLEAU RD

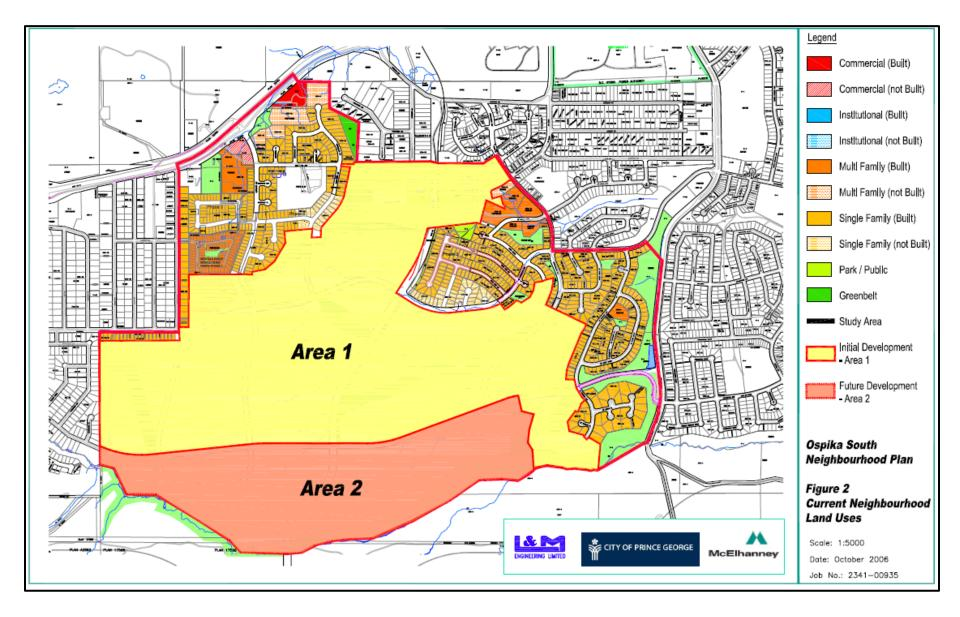
Presented by L&M Engineering Ltd. on behalf of Ridgecrest Development Group

P2

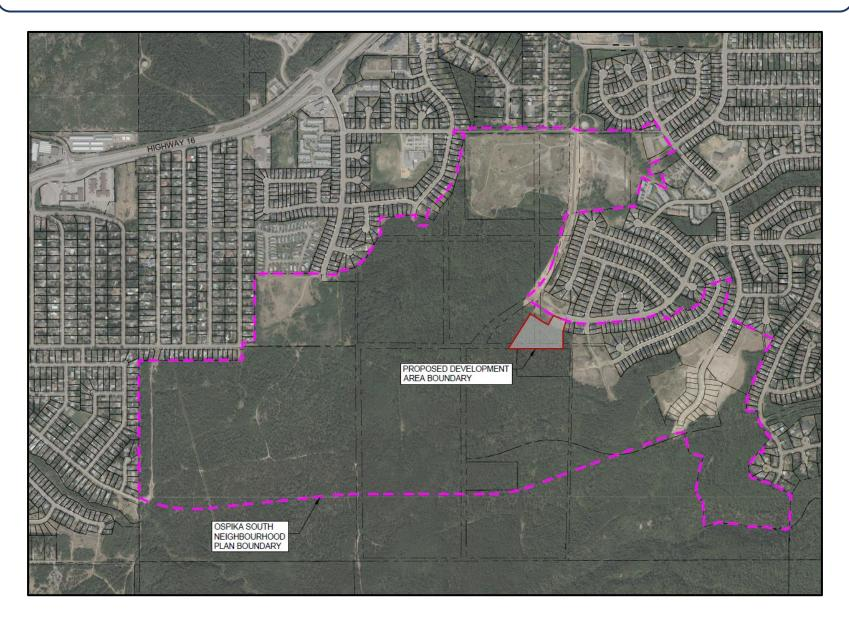
# **SUBJECT AREA**



# Ospika South Neighbourhood Plan



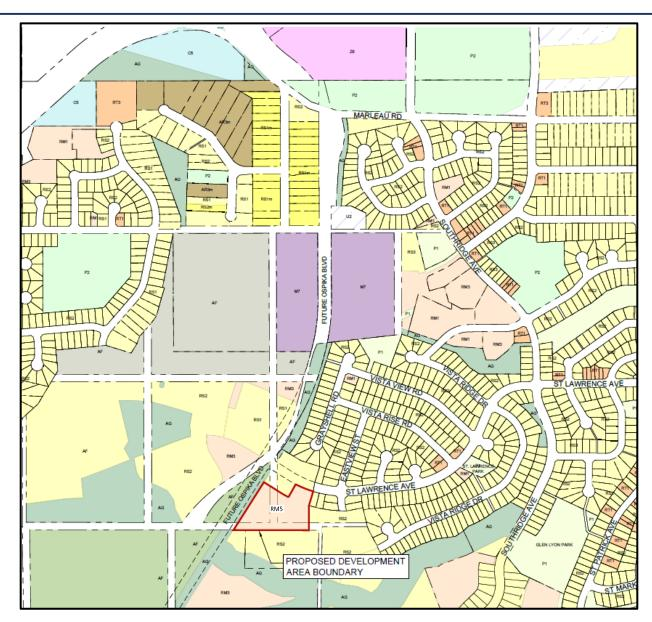
# Ospika South Neighbourhood Plan



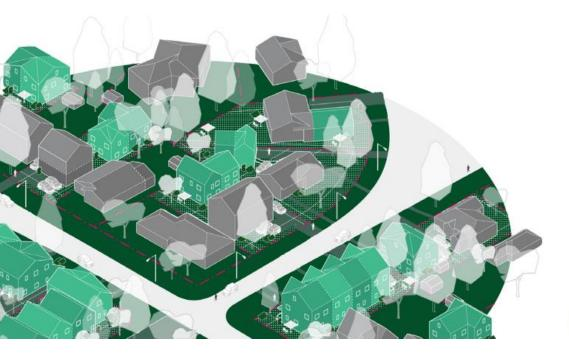
## **Existing & Proposed OCP Designations**



## **Existing & Proposed Zoning**



## **SSMUH** (Small Scale Multi-Unit Housing)



The aim of small-scale multiunit housing is to increase housing supply and diversity in Neighbourhoods.

Image credit: Cascadia Architects Inc.

# **Open House**

#### In-person Open House

- ▶ June 5<sup>th</sup>, 2024, at the Columbus Community Centre
- Advertised via hand delivered invitations on May 21<sup>st</sup>, 2024, to homes on St Lawrence Avenue, Eastview Street, and Grayshell Road

#### Public Comments:

- Common Concerns:
  - Traffic, permitted RM5 housing forms, need for park development, and school capacity

#### Open House Summary Report

- Included with Staff Report to Council
- Includes all neighbour correspondence received by L&M up to June 18<sup>th</sup>, 2024, all questions and comments received during Open House & L&M's response to questions and comments received during the Open House.



The address for this property is 5400 St. Lawrence Avenue/2800 Visita Mige Drive, as there are multiple access points via St. Lawrence Avenue. This Mige Drive, and Southridge Avenue. The entire subject property is approximately 33.54 hectares (ha) in size and is entirely located within the municipal boundaries of the City of Frince George, however the area proposed for a recoming and Official Community Nam ameriment application is approximately 13.18 h.

# Traffic Impact Study

### TRAFFIC IMPACT STUDY (TIS)

- Original TIS for Area F and Area G approved in April 2009. TIS Update Letter approved in July 2024 and indicated that 2009 TIS recommendations still valid
- TIS Recommendations Include:
  - Restricting development on St. Patrick Avenue until an extension to Glen Lyon Way is made in a westerly direction commencing at St Patrick Avenue and terminating at the future Southridge Avenue extension or until the City constructs an extension to Glen Lyon Way in an eastward direction commencing at St Patrick Avenue and terminating at Domano Boulevard.
  - Install a 4-way traffic stop at Southridge and St. Lawrence to replace the existing two way stop signs on Southridge Avenue. In addition to the four stop signs, a 'Stop Sign Ahead' sign will be installed on the west leg of the intersection.



# Thank you for your consideration